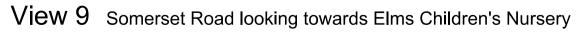


View 1 Colonnade at listed Metallurgy and Materials Building



View 5 Towards Weather Station






## Project 21: Photographs of existing



View 2 Towards garden south of Data Centre



View 6 Listed cottage at Elms Plant Nursery




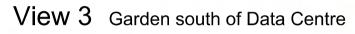
View 10 Somerset Road looking towards Park Grange

Rev	Date	Description













View 7 Elms Children's Nursery garden and fenced pond





View 11 Park Grange Garden



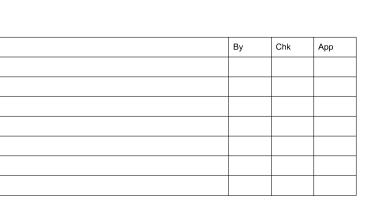
View 4 Data Centre into field beyond



View 8 Elms Children's Nursery car park



View 12 The Vale



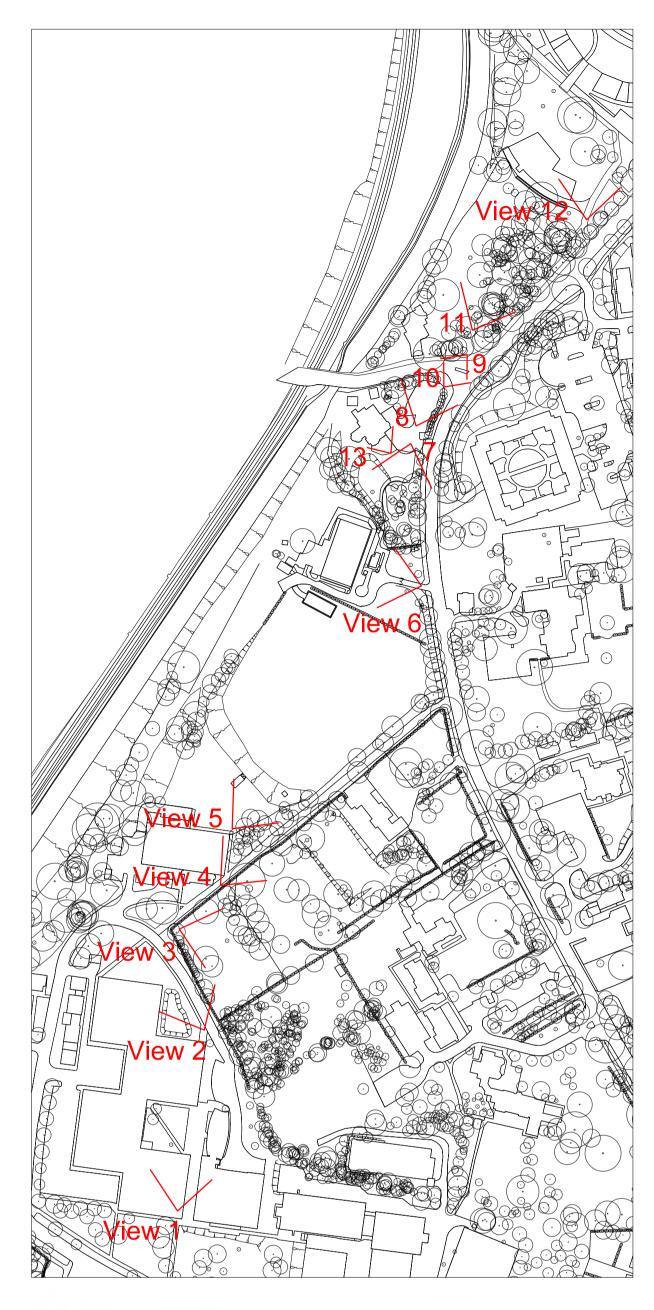
GENERAL NOTES

DO NOT SCALE DRAWINGS. USE FIGURED DIMENSIONS ONLY. ALL DIMENSIONS TO BE CHECKED ON SITE DISCREPANCIES TO BE REPORTED IMMEDIATELY TO THE ARCHITECT FOR STRUCTURAL DIMENSIONS AND SETTING OUT SEE STRUCTURAL ENGINEERS DRAWINGS

ALL INFORMATION SUBJECT TO STATUTORY APPROVALS BEING OBTAINED INFORMATION NOT TO BE USED OTHER T HAN AS DEFINED BY THE DRAWING STATUS

Edgbaston Central Campus Development Drawing No. 0504 - A HA- 21 - 101 - B Hybrid Planning Application Scale NTS @ A1 File Name N/A Project 21: Route to the Vale Existing, sheet 2/2 Date 06/02/2012

## VIEWS KEY







View 13 Listed Elms Children's Nursery

9 HENEAGE STREET, SPITALFIELDS, LONDON, E1 5LJ NOTE DO NOT SCALE DRAWINGS. ALL DIMENSIONS TO BE CHECKED ON SITE. ERRORS TO BE REPORTED IMMIEDIATELY TO THE ARCHITECT ARCHITECTS