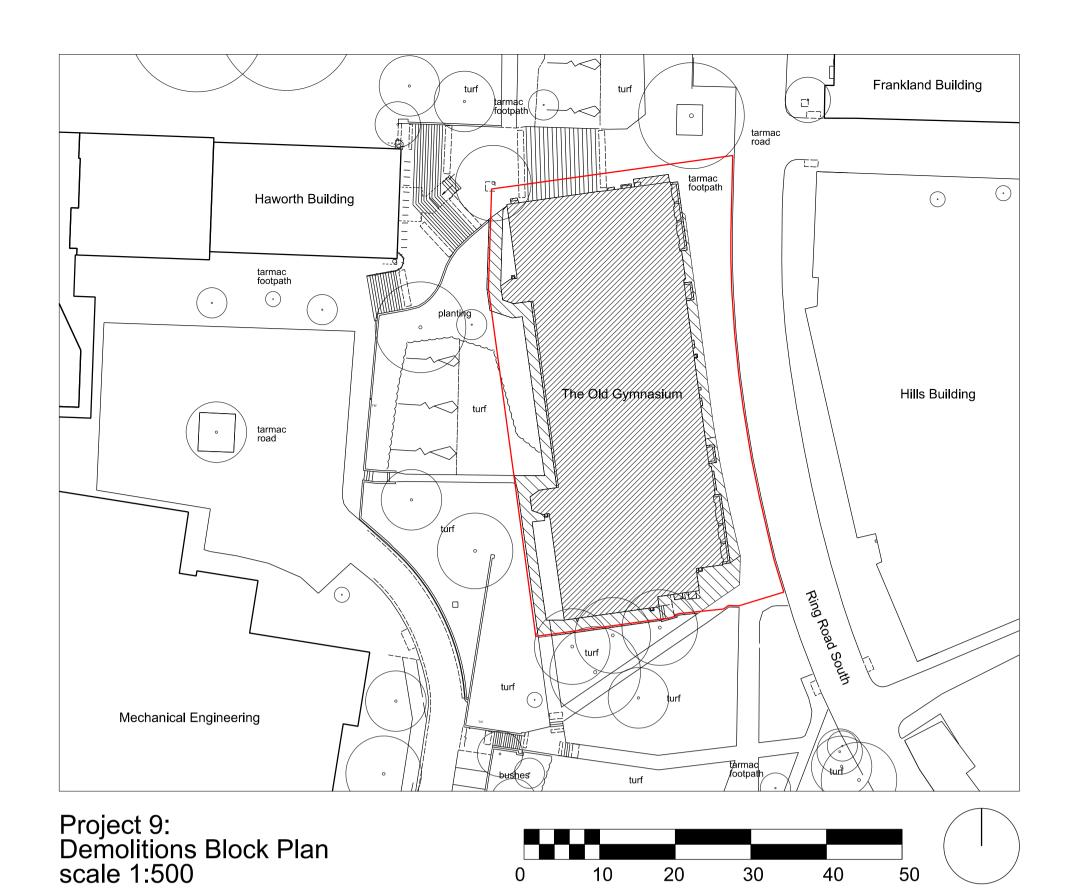
	University Road East			
		Staff House Plaza		
				Chancellor
			Ring	Road South
	Gra Selly Oak Ne			
				AL

Project 9: Site Location Plan - scale 1:1250

0 10 20 30 40 50m

	1			1	1	7		
Rev	Date	Description	Ву	Chk	Арр		Rev	Date
-	02.03.2012	PLANNING ISSUE	TF	LP	LP			
А	09.03.2012	RE- ISSUED FOR PLANNING	TF	LP	LP			
						-		

te Description



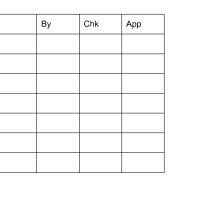


View 1



View 3

Project 9: Photographs of existing



GENERAL NOTES

DO NOT SCALE DRAWINGS. USE FIGURED DIMENSIONS ONLY. ALL DIMENSIONS TO BE CHECKED ON SITE DISCREPANCIES TO BE REPORTED IMMEDIATELY TO THE ARCHITECT FOR STRUCTURAL DIMENSIONS AND SETTING OUT SEE STRUCTURAL ENGINEERS DRAWINGS

View 2



View 4

ALL INFORMATION SUBJECT TO STATUTORY APPROVALS BEING OBTAINED INFORMATION NOT TO BE USED OTHER T HAN AS DEFINED BY THE DRAWING STATUS Edgba Hybric Projec Existir

KEY

Planning Application Site Boundary

— University of Birmingham Land Ownership Boundary

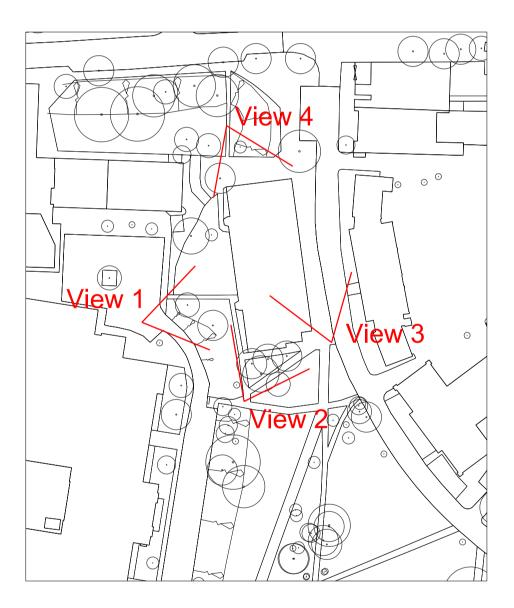


Buildings to be demolished

Existing surfaces to be removed



VIEWS KEY



Edgbaston Central Campus Development Drawing No.0504 - A HA- 09 - 100 AHybrid Planning Applicationscale1:500, 1:1250 @ A1

Project 9: Demolition of Old Gym Existing, Demolitions

Scale 1:500, 1:1250 @ A1 File Name N/A

Date 01/02/2012

9 HENEAGE STREET, SPITALFIELDS, LONDON, E1 5LJ

NOTE DO NOT SCALE DRAWINGS. ALL DIMENSIONS TO BE CHECKED ON SITE. ERRORS TO BE REPORTED IMMIEDIATELY TO THE ARCHITECT

MJP ARCHITECTS